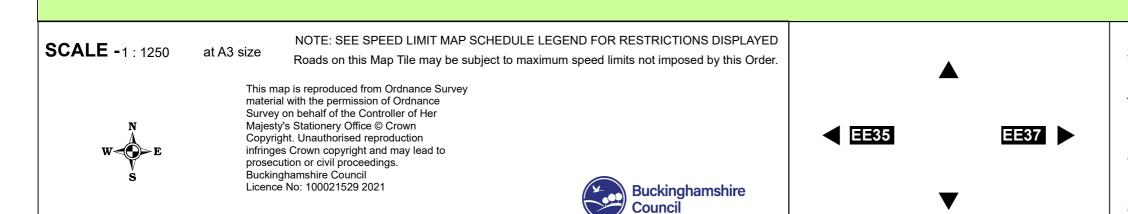
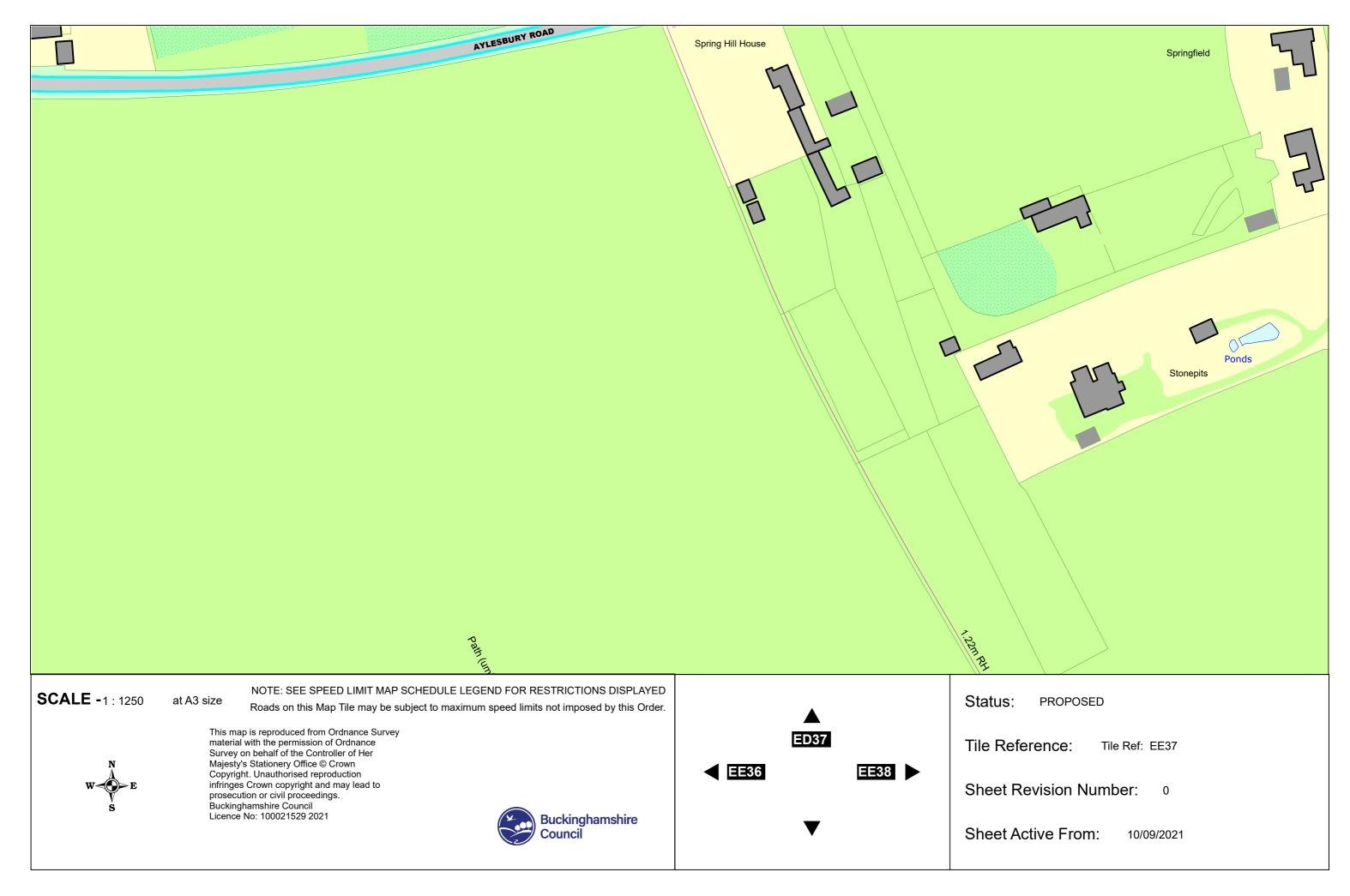
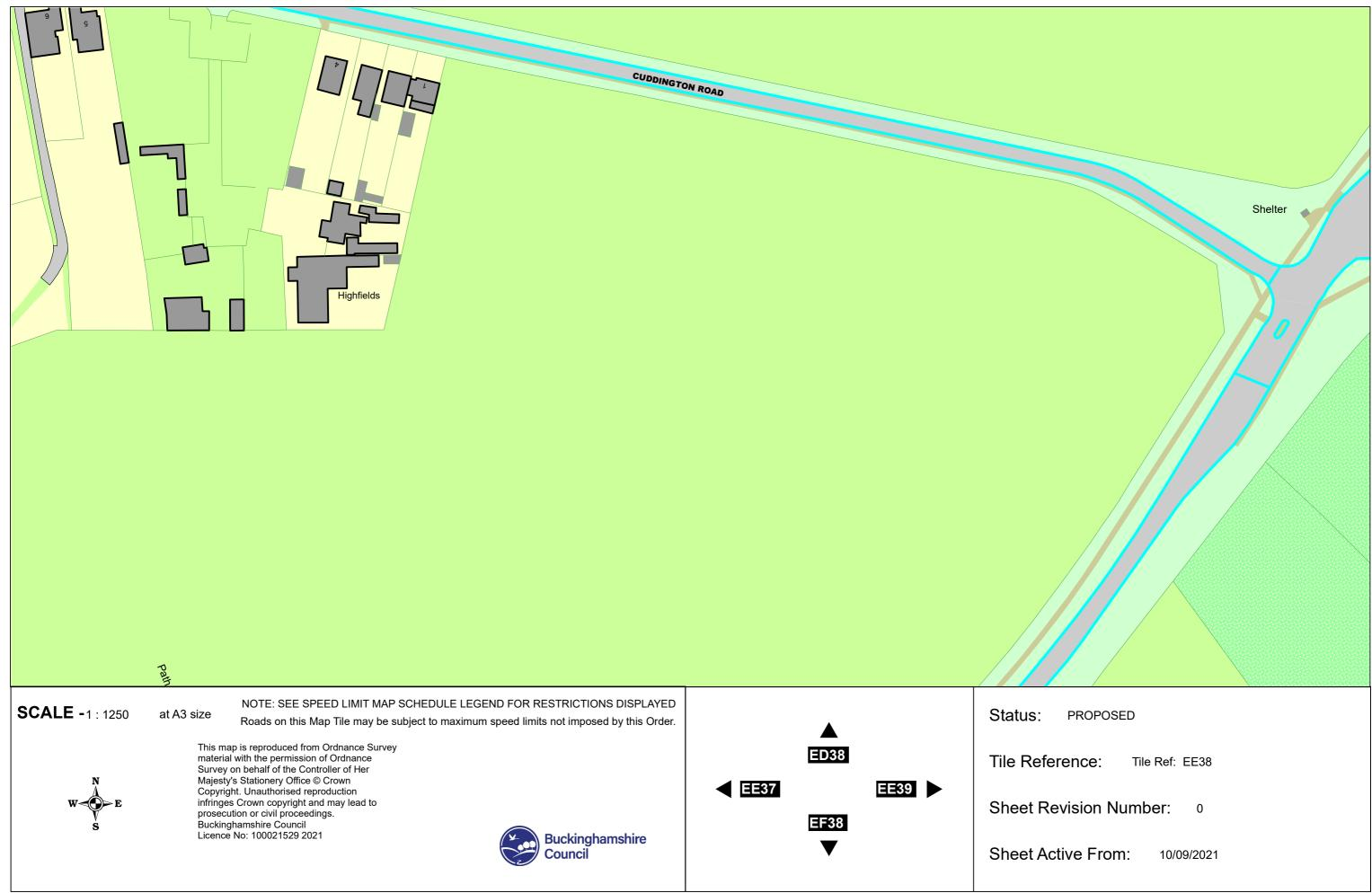
SCALE -1: 1250 at A3 size NOTE: SEE SPEED LIMIT MAP SCHEDULE LEGEND FOR RESTRICTIONS DISPLAYED Roads on this Map Tile may be subject to maximum speed limits not imposed by this Order. Image: state in the state	 ▲ ▲ EE34 ■ 	EE36 Shee	s: PROPOSED Reference: Tile Ref: EE35 t Revision Number: 0 t Active From: 10/09/2021

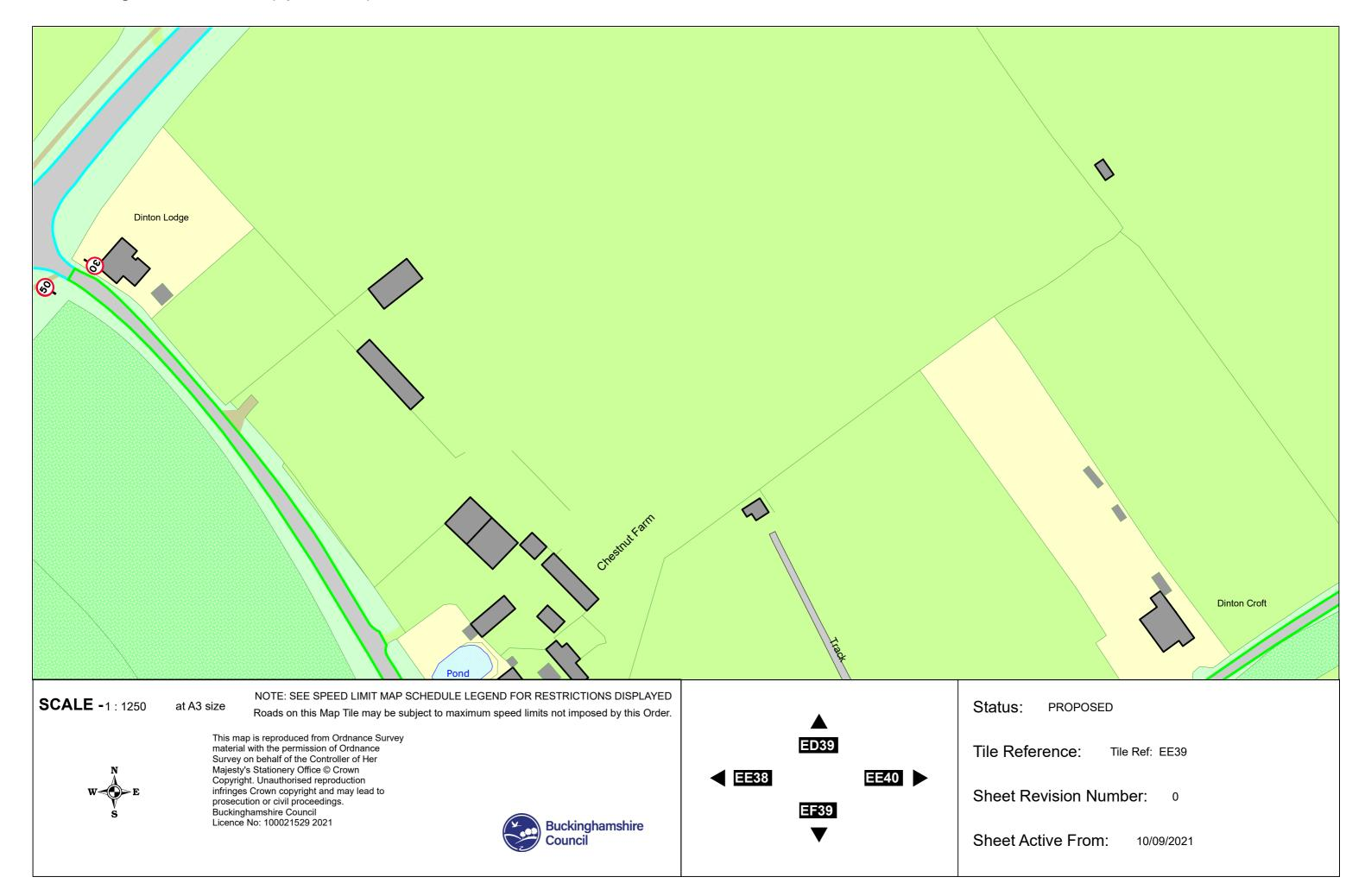


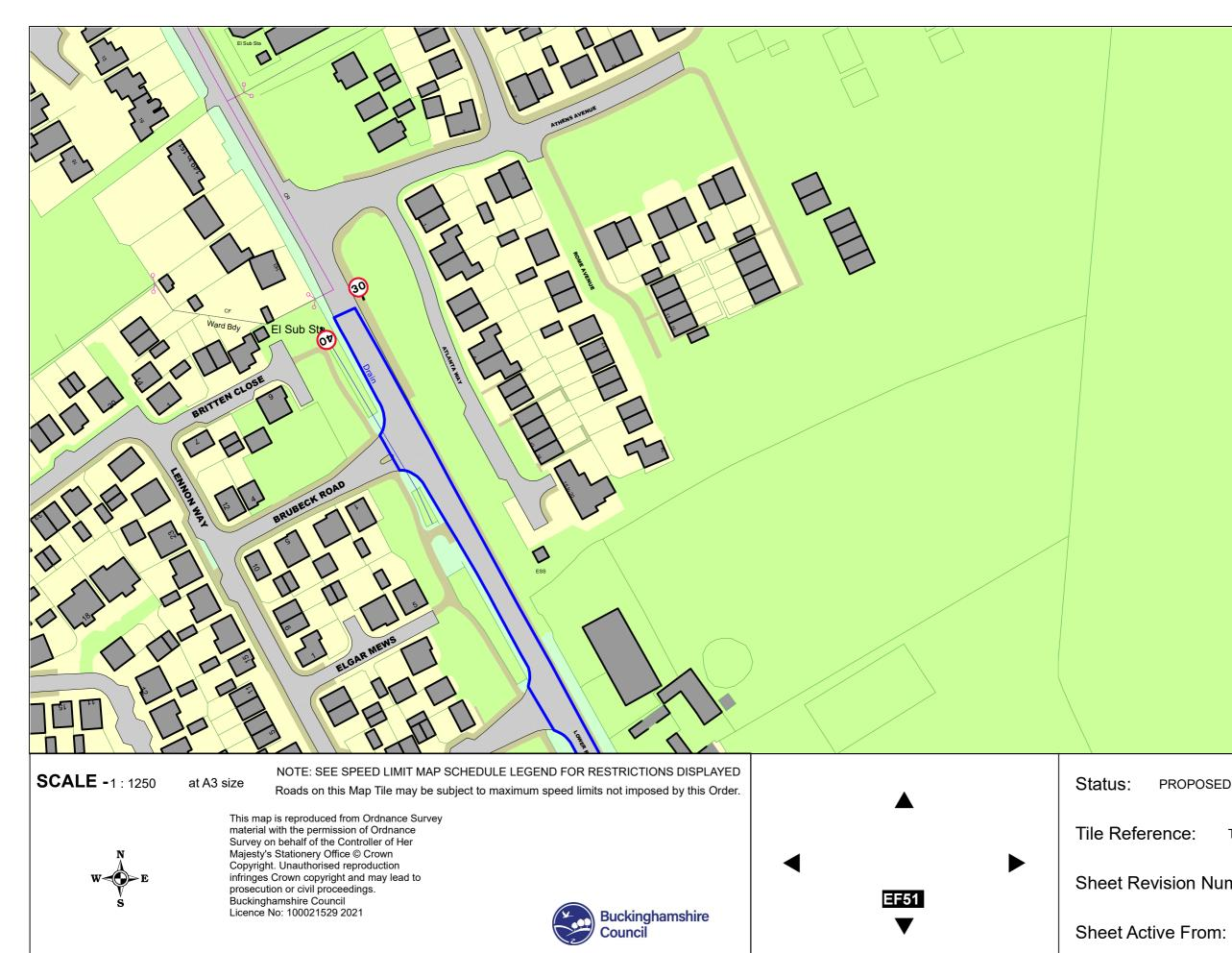


Sheet Active From: 10/09/2021





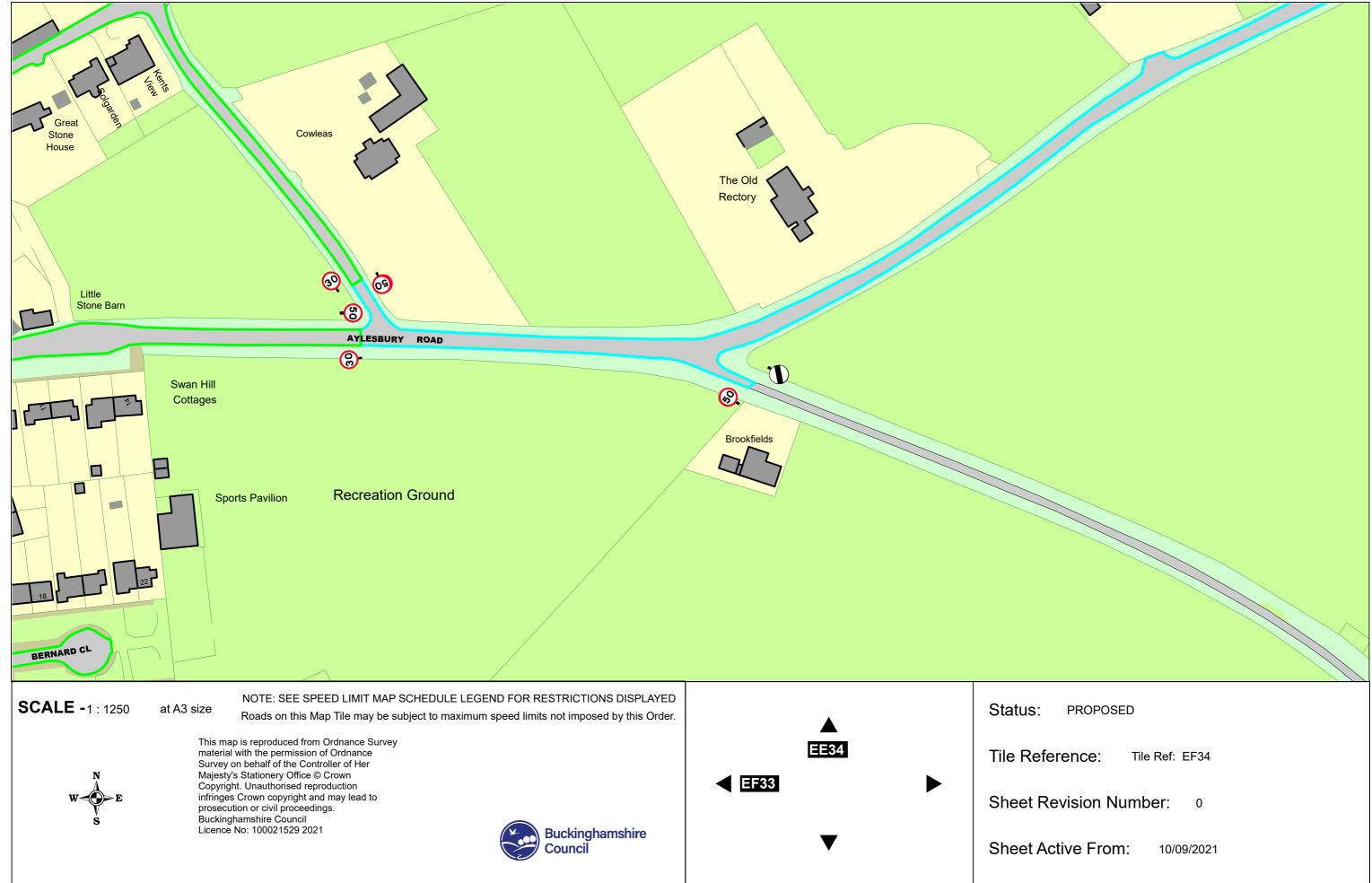


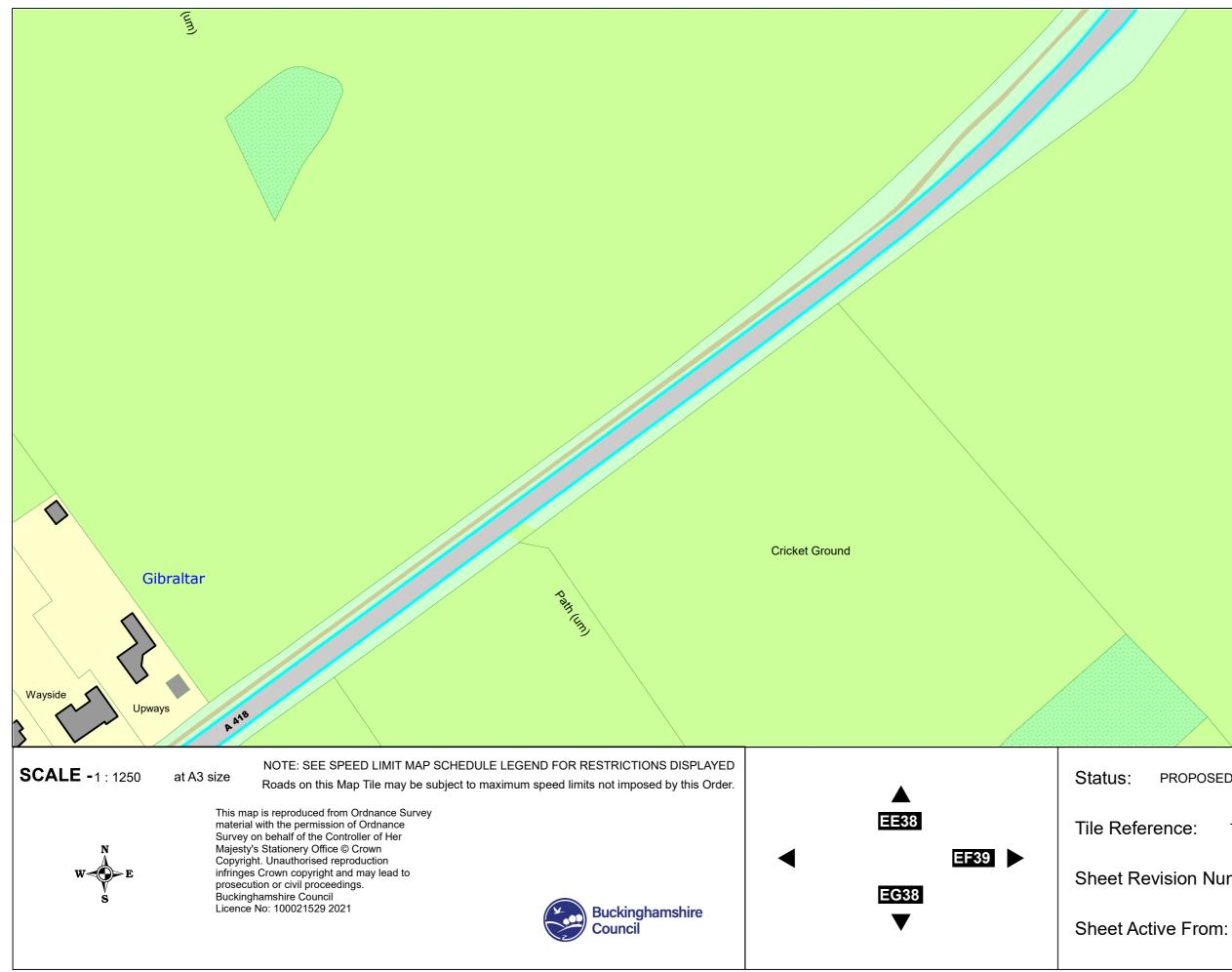


PROPOSED

Tile Ref: EE51

Sheet Revision Number: 0

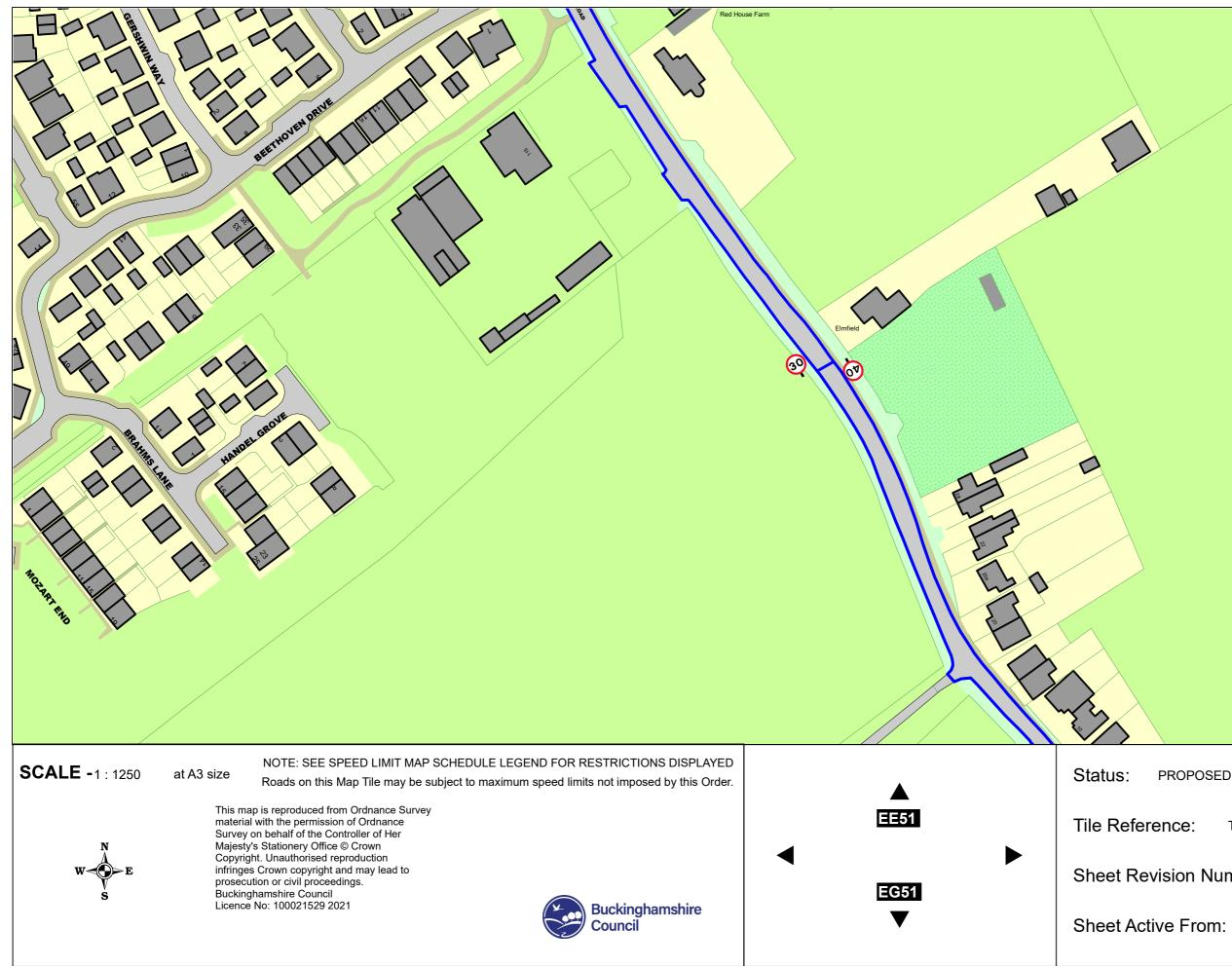






Tile Ref: EF38

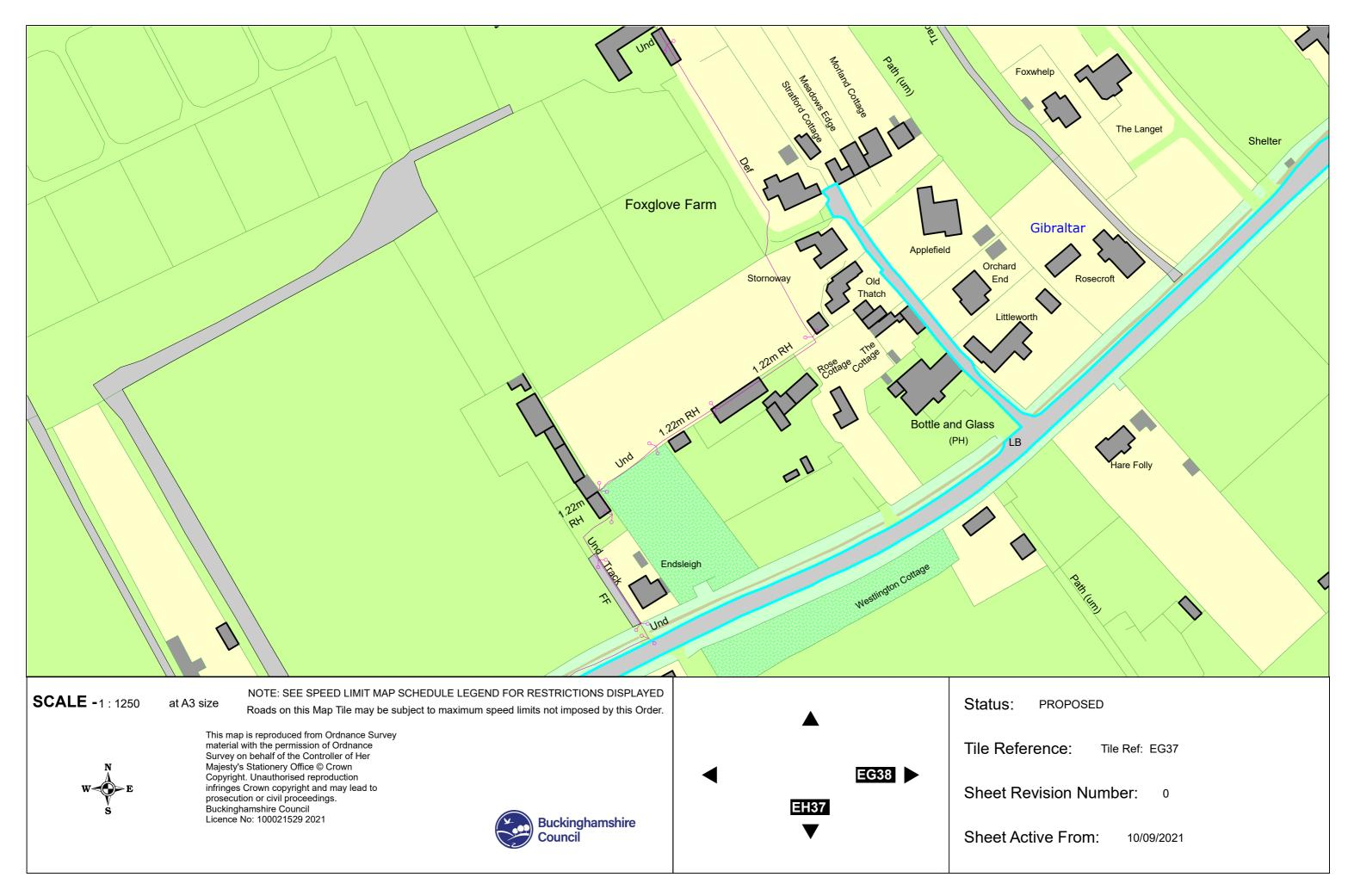
Sheet Revision Number: 0

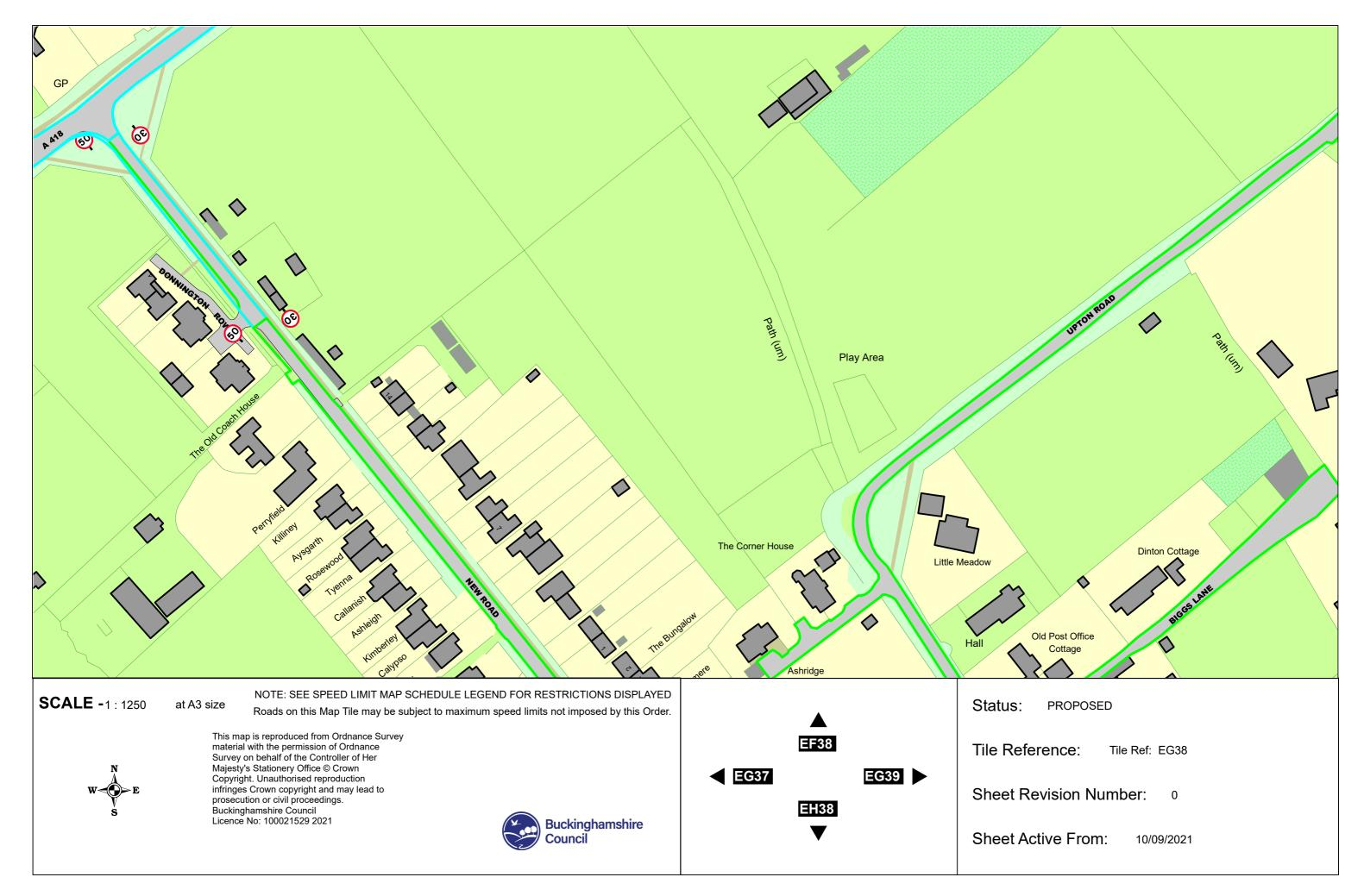


PROPOSED

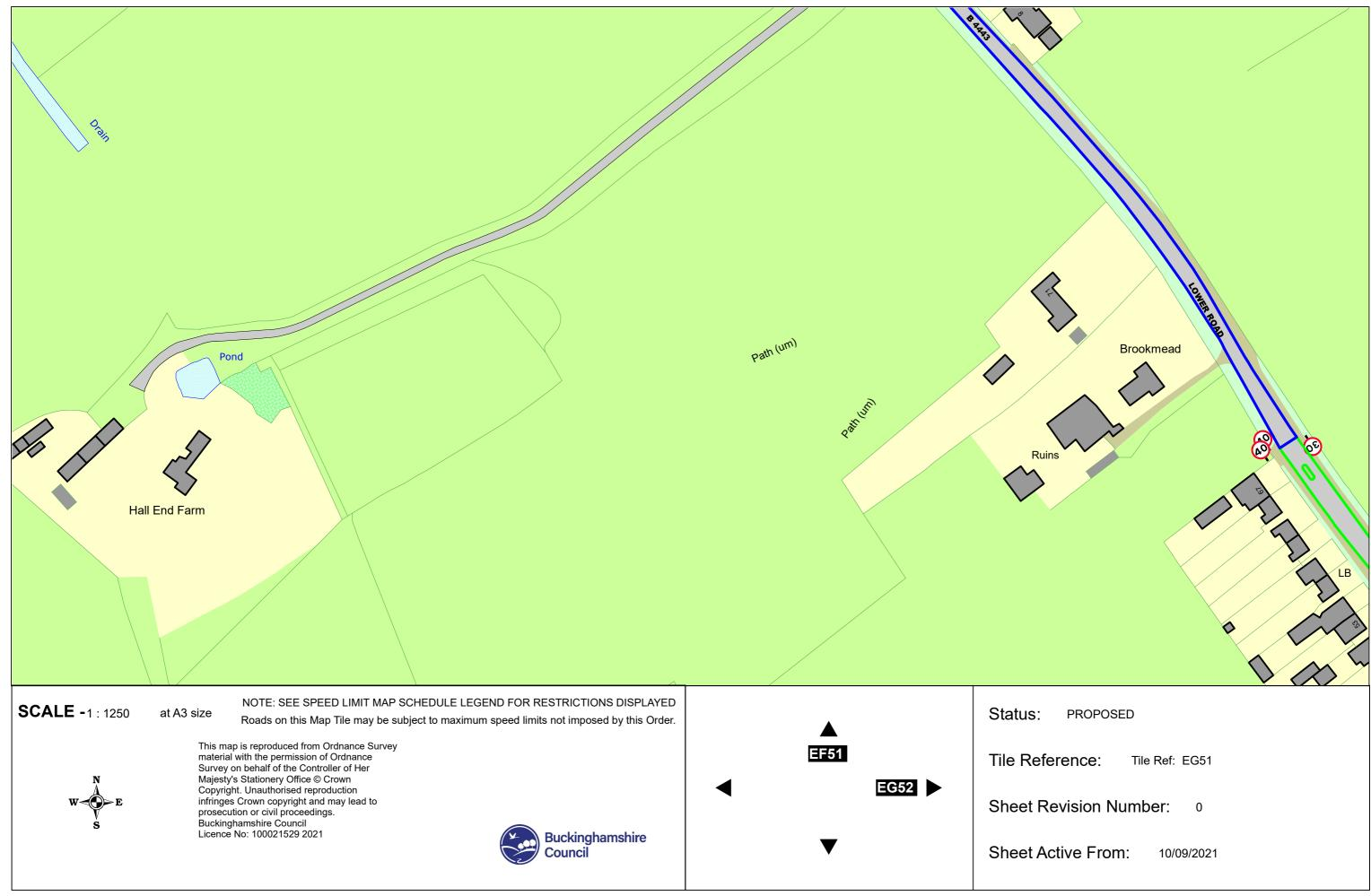
Tile Ref: EF51

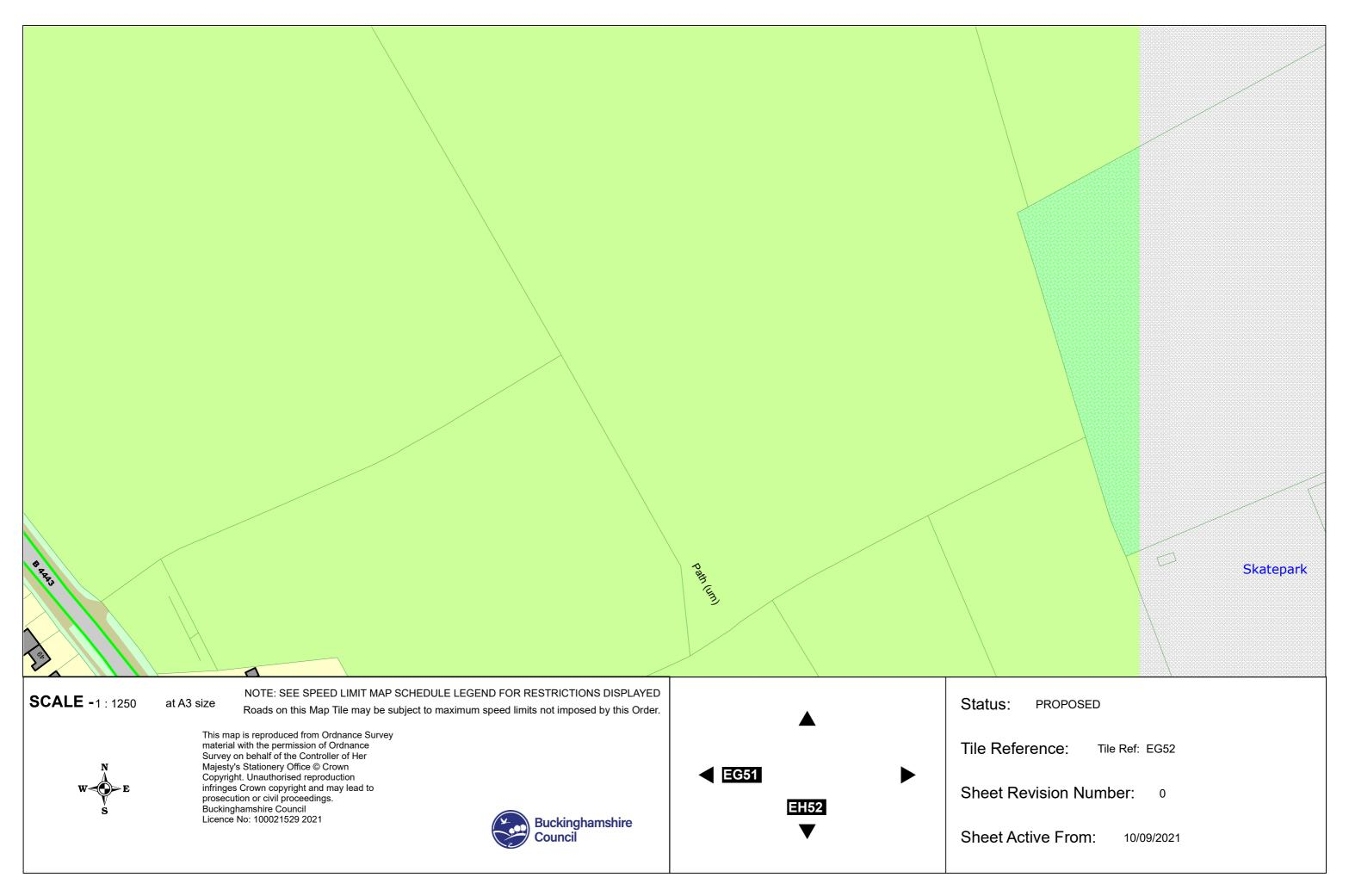
Sheet Revision Number: 0

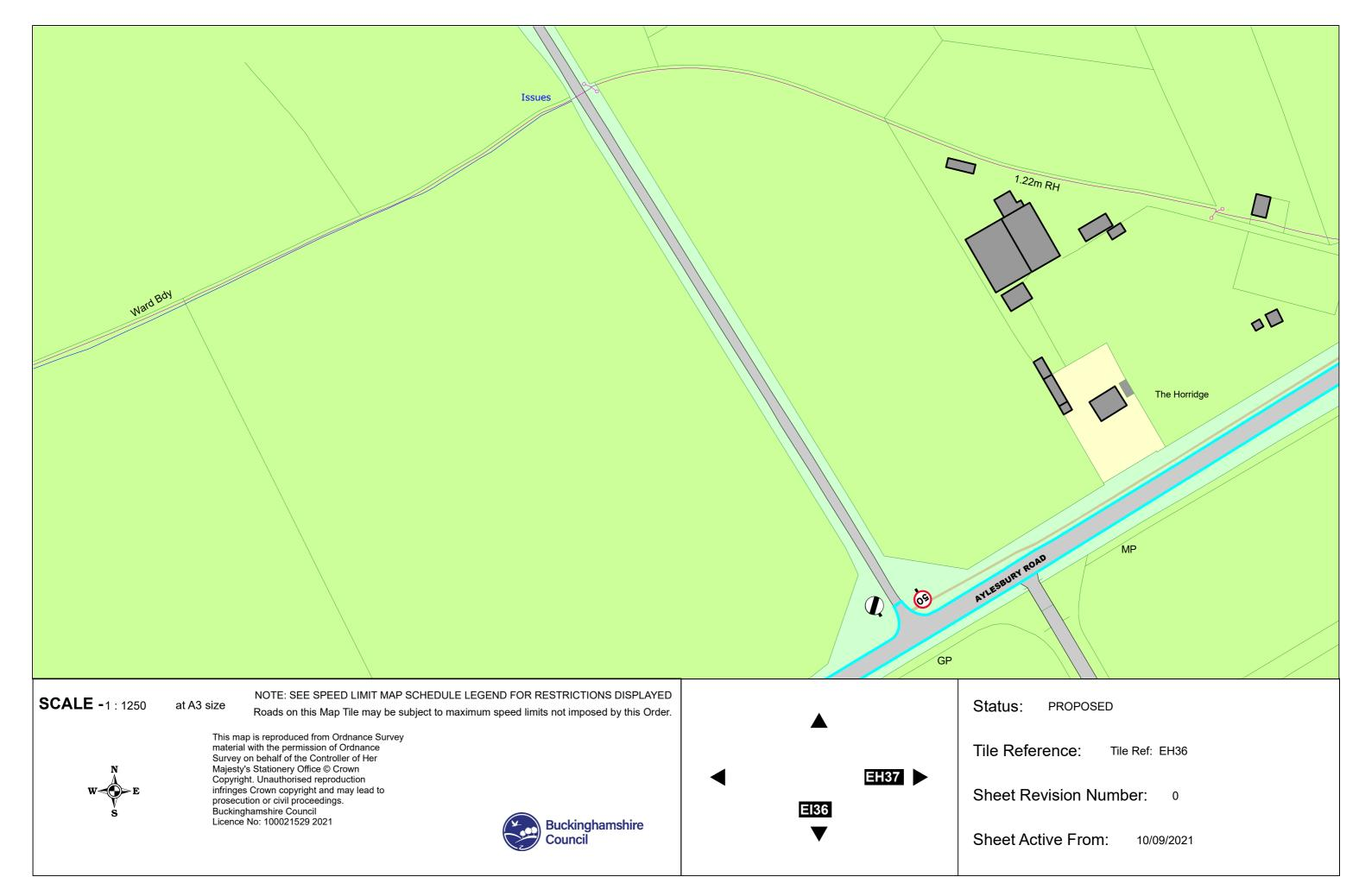


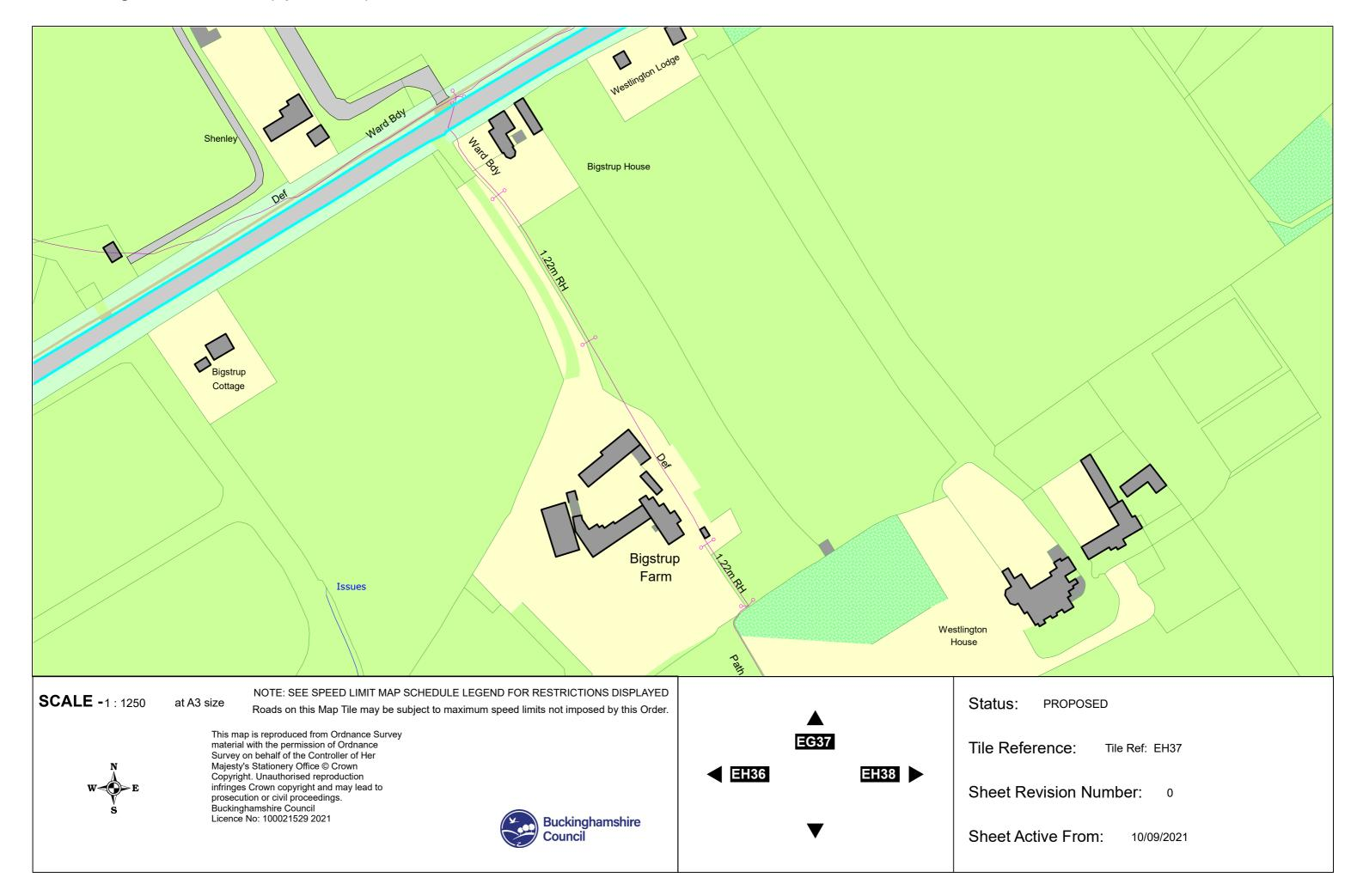
















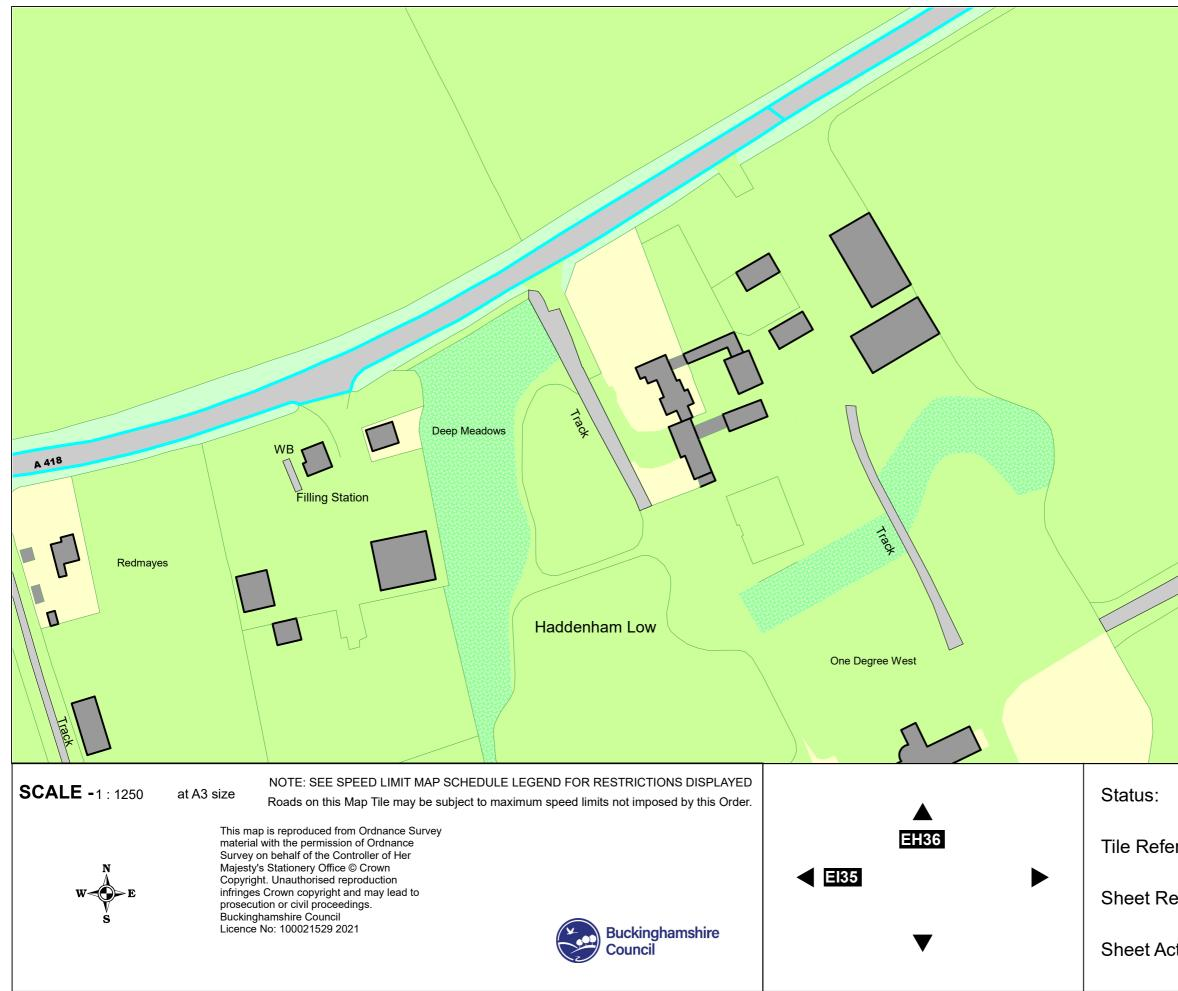




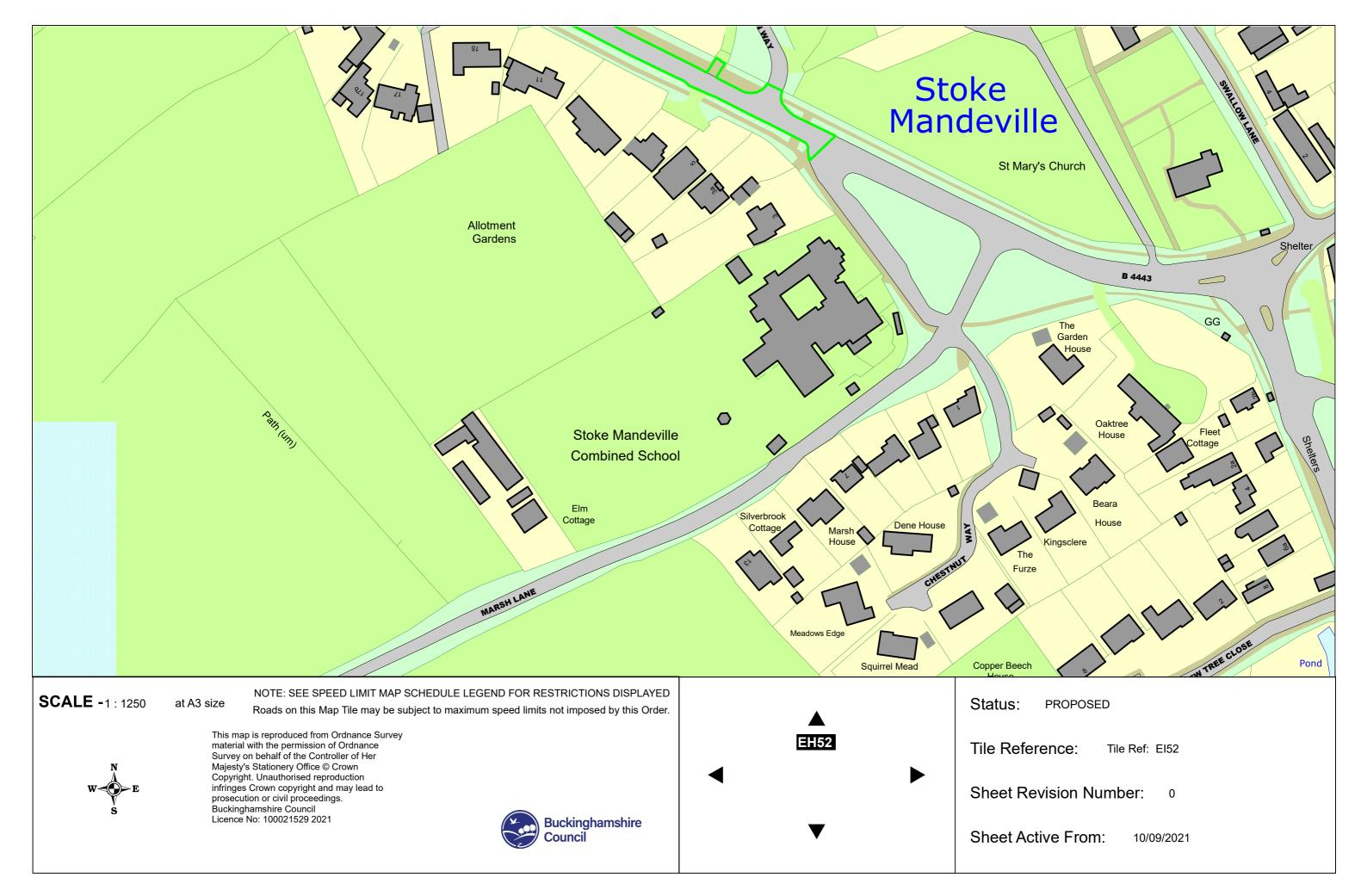
PROPOSED

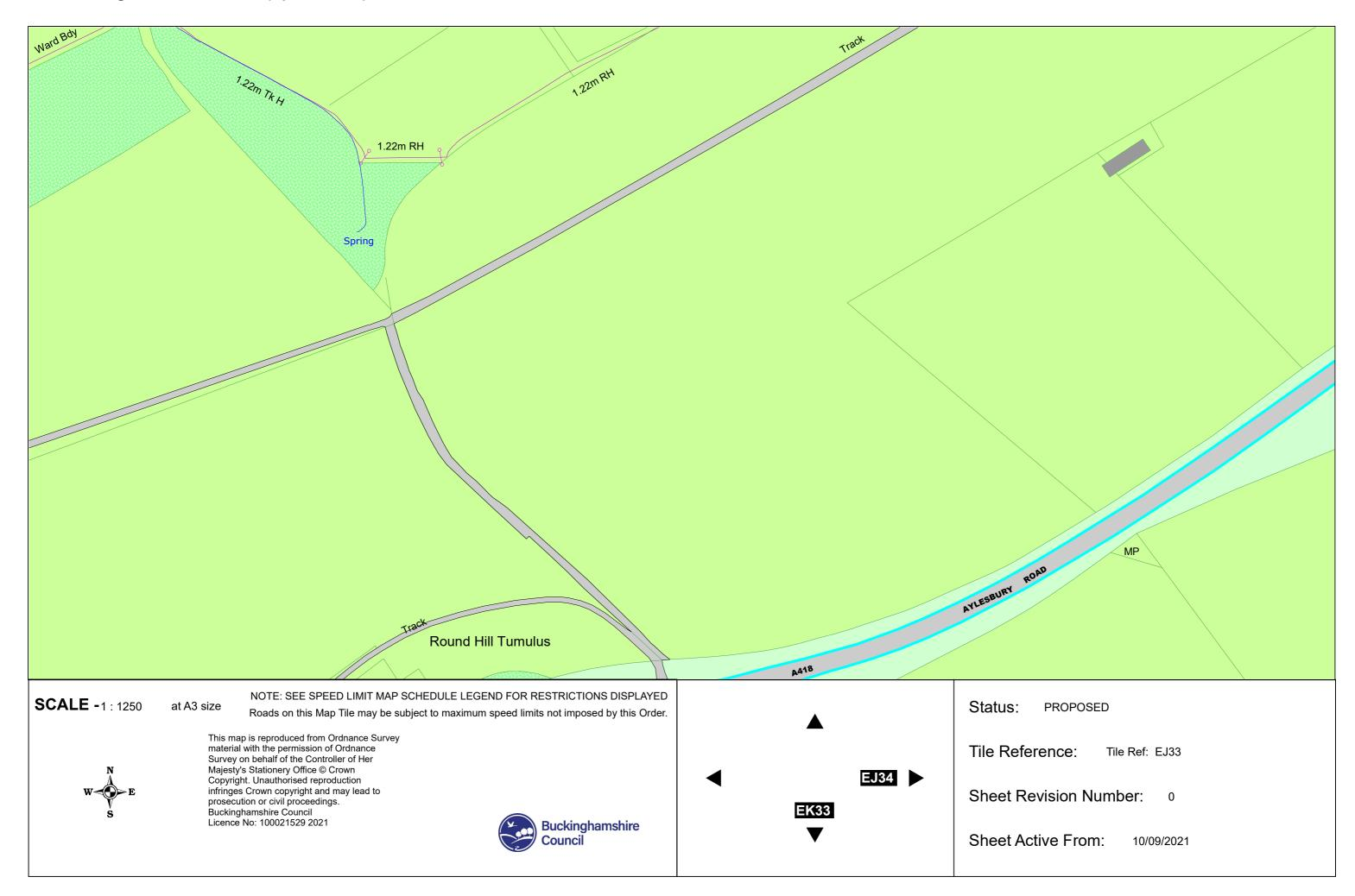
Tile Ref: EI35

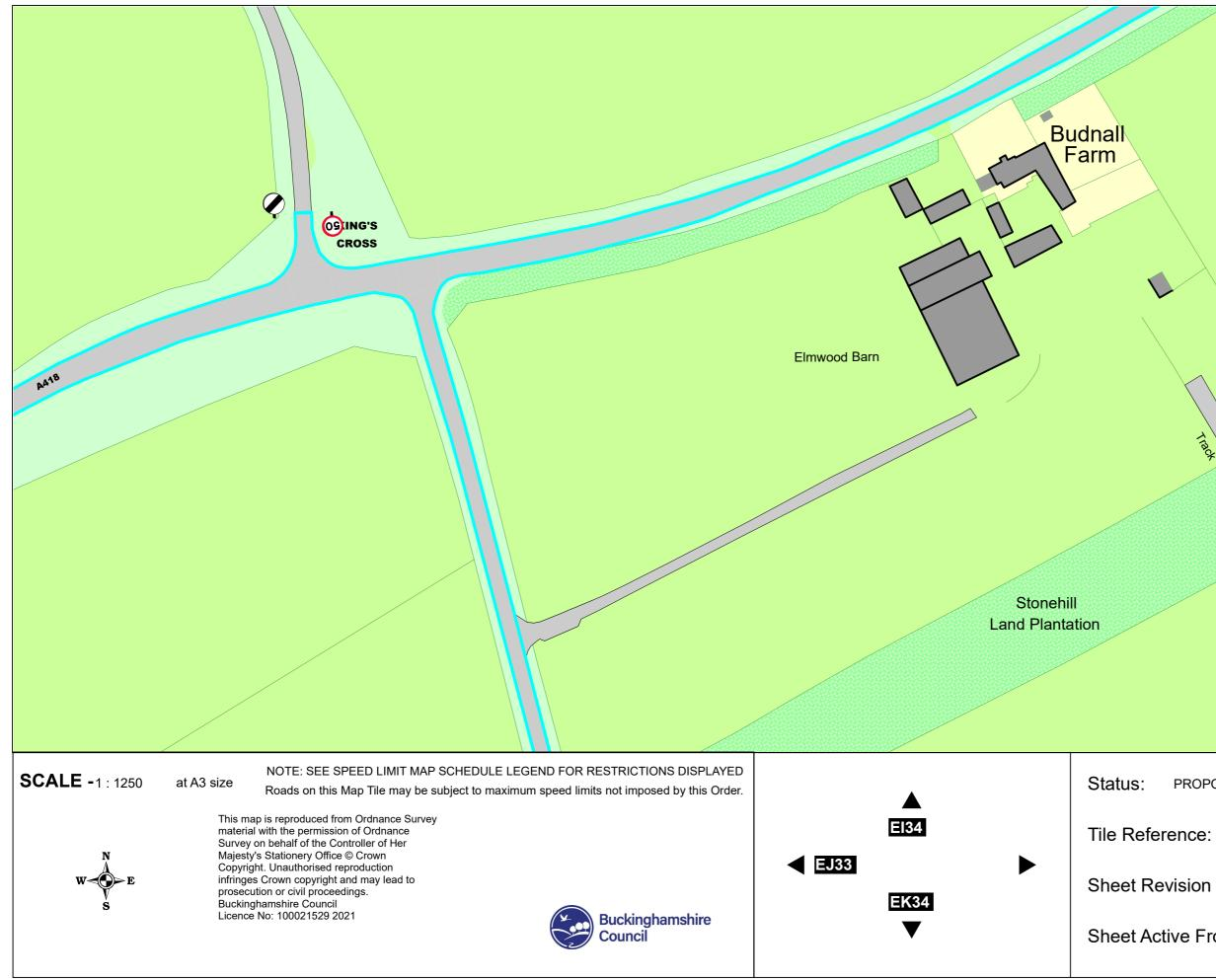
Sheet Revision Number: 0



PROPOSED
erence: Tile Ref: El36
evision Number: 0
ctive From: 10/09/2021





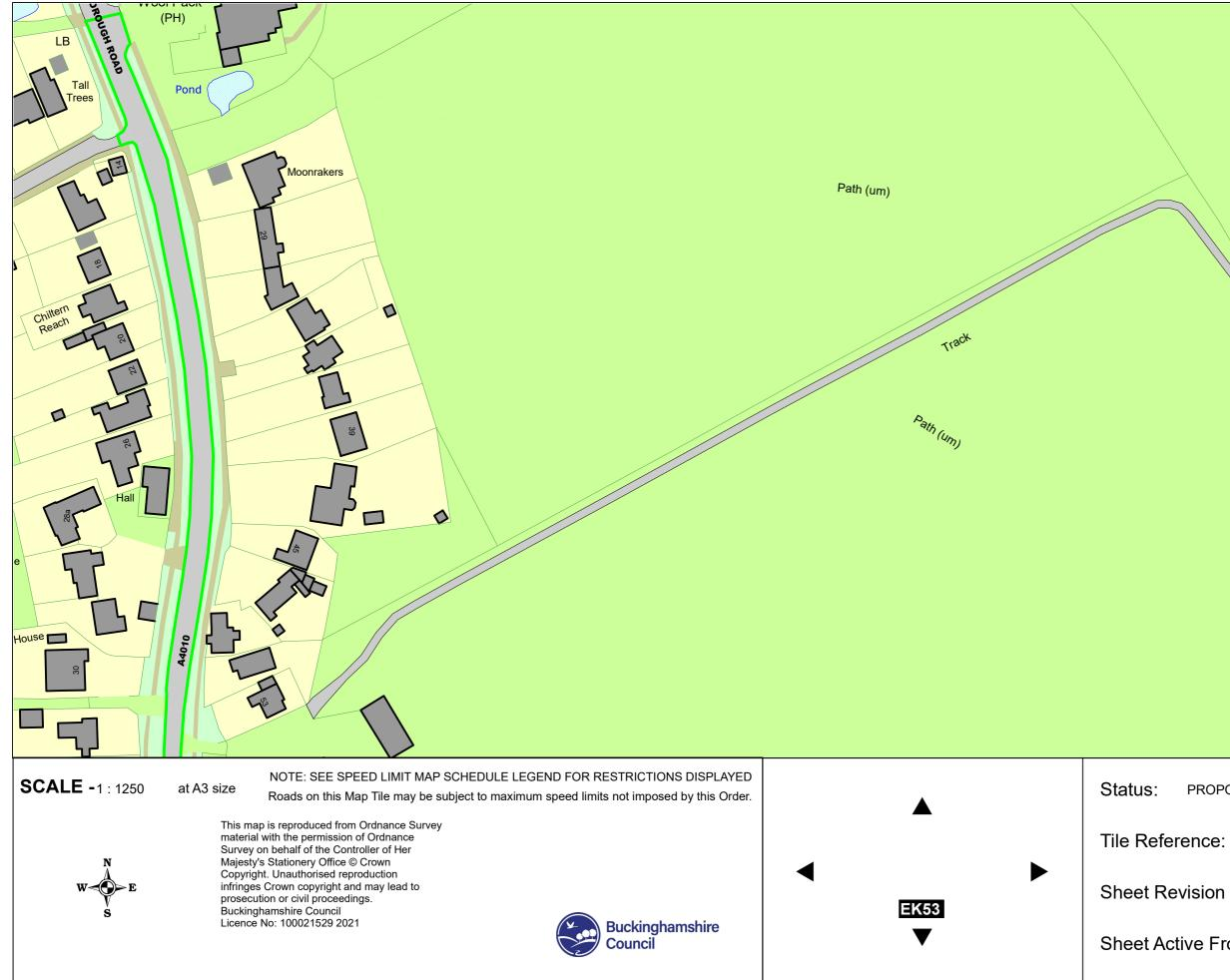


PROPOSED

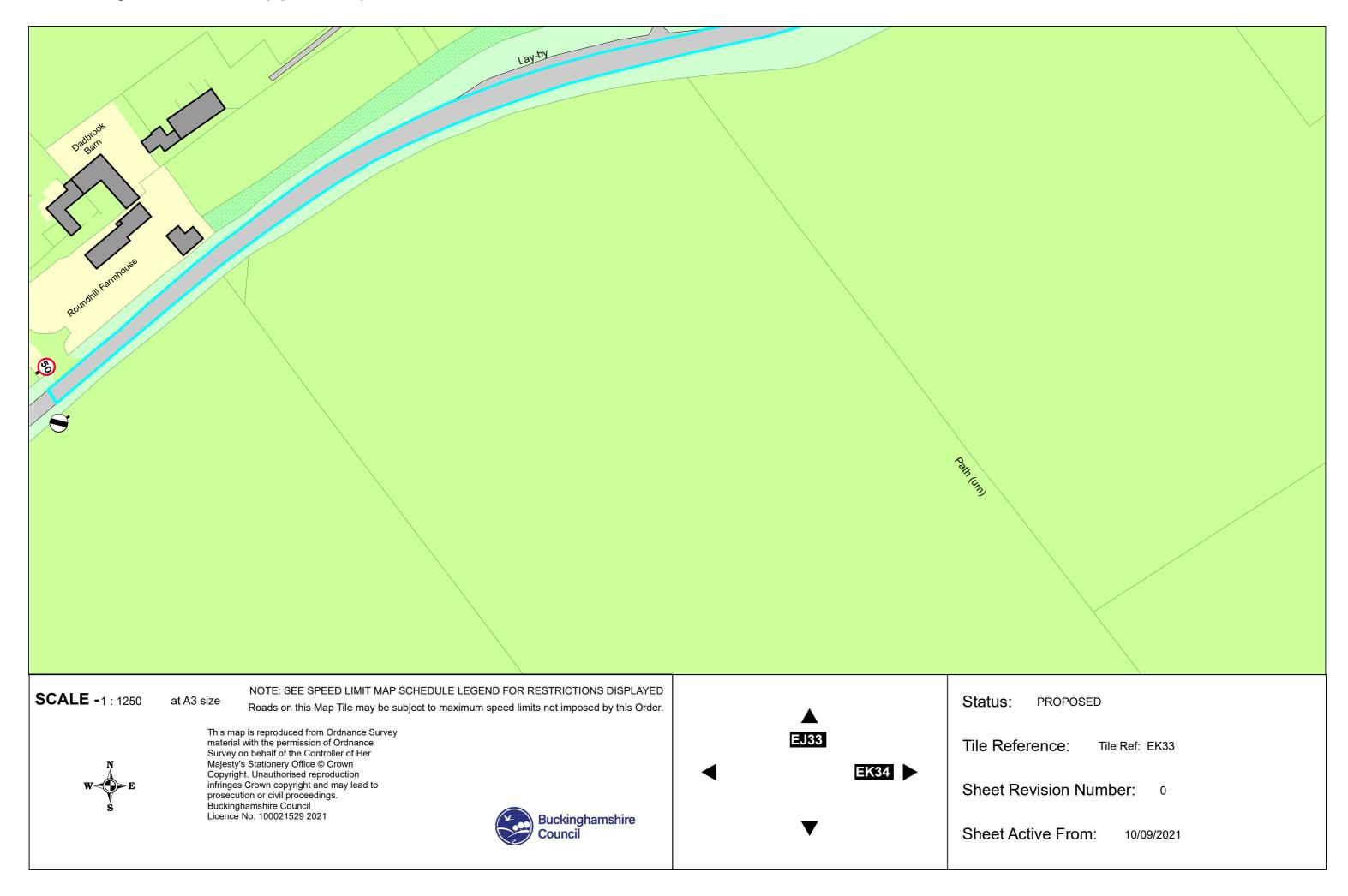
Tile Ref: EJ34

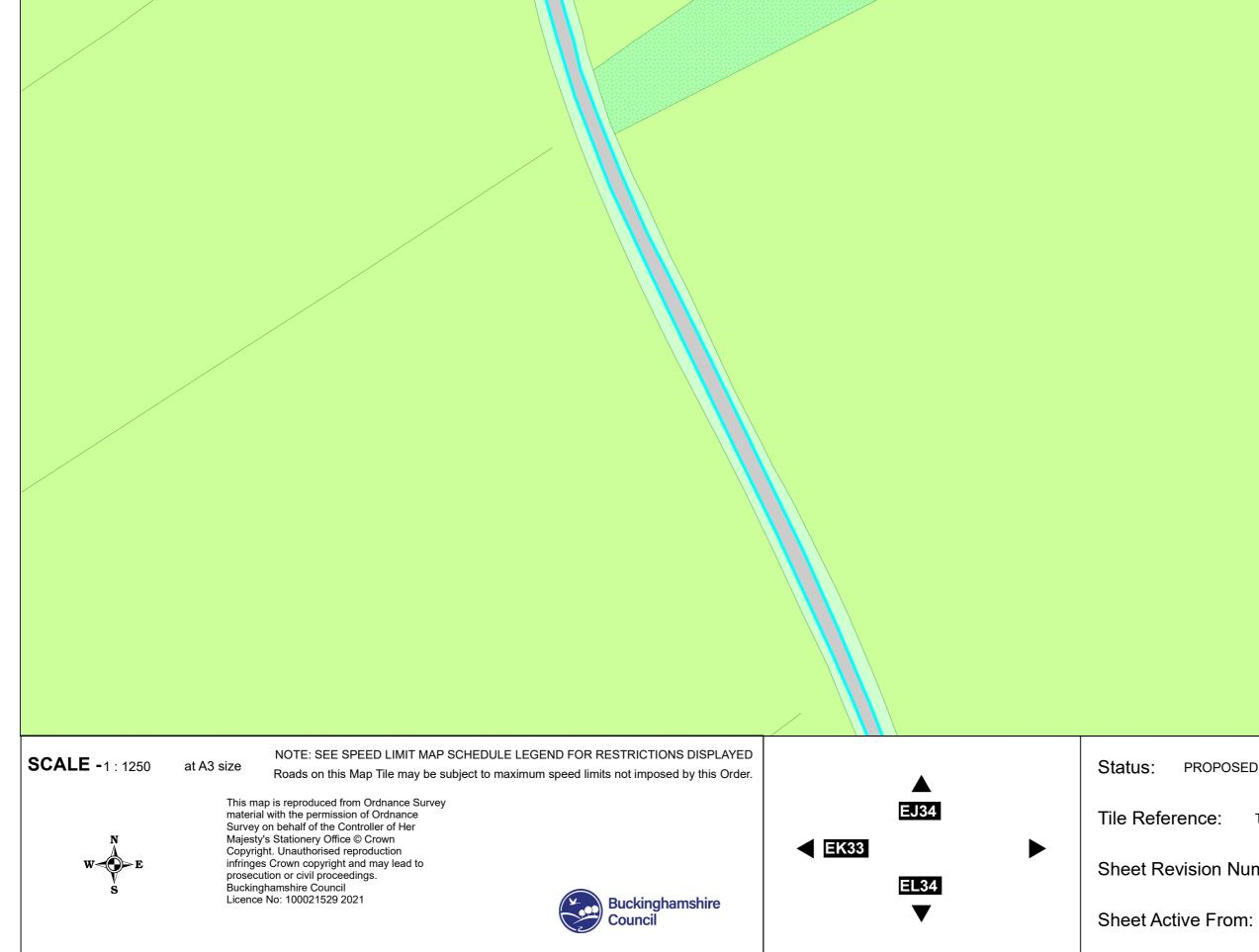
Sheet Revision Number: 0

Sheet Active From: 10/09/2021



PROPOSED Tile Ref: EJ53 Sheet Revision Number: 0 Sheet Active From: 10/09/2021

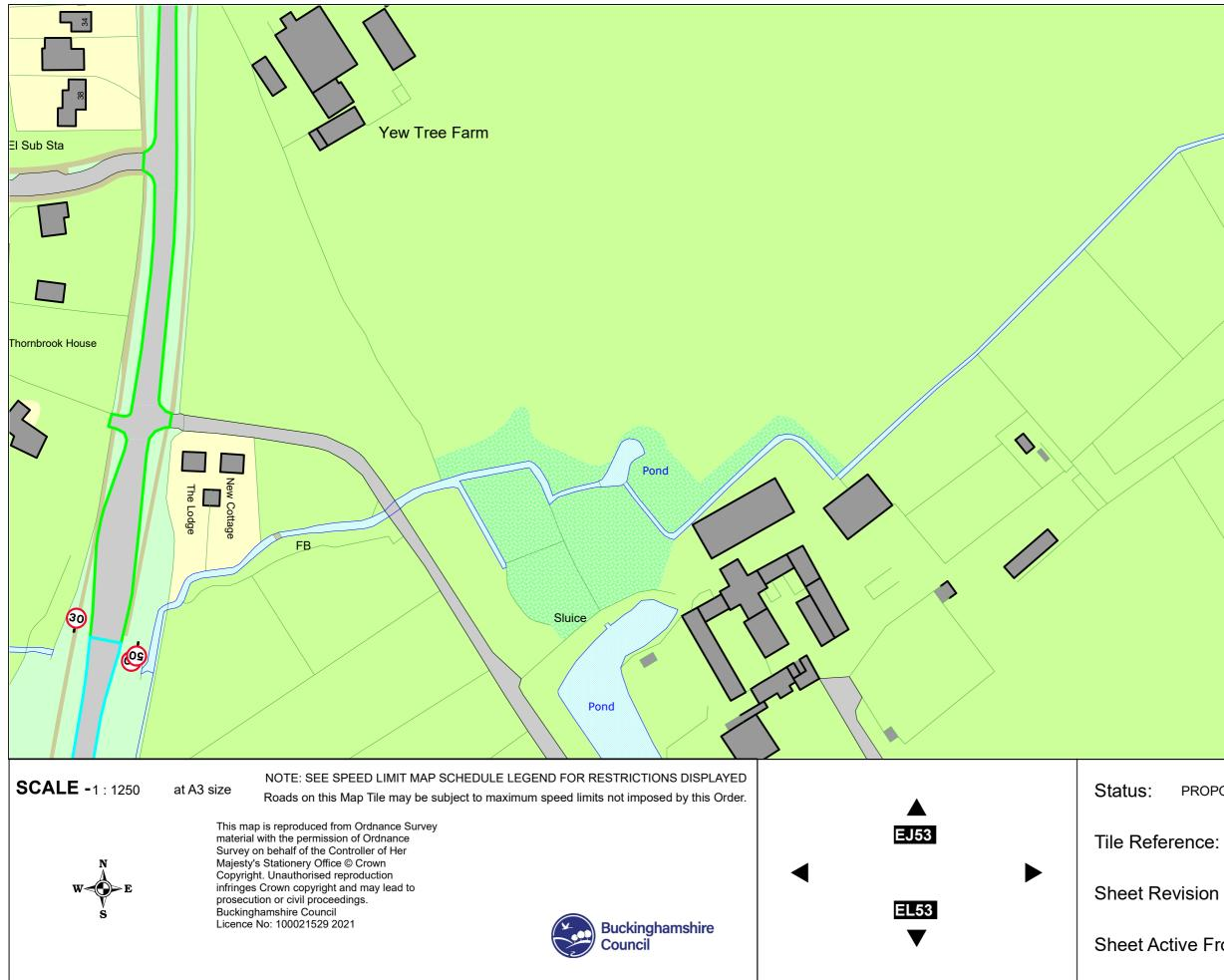




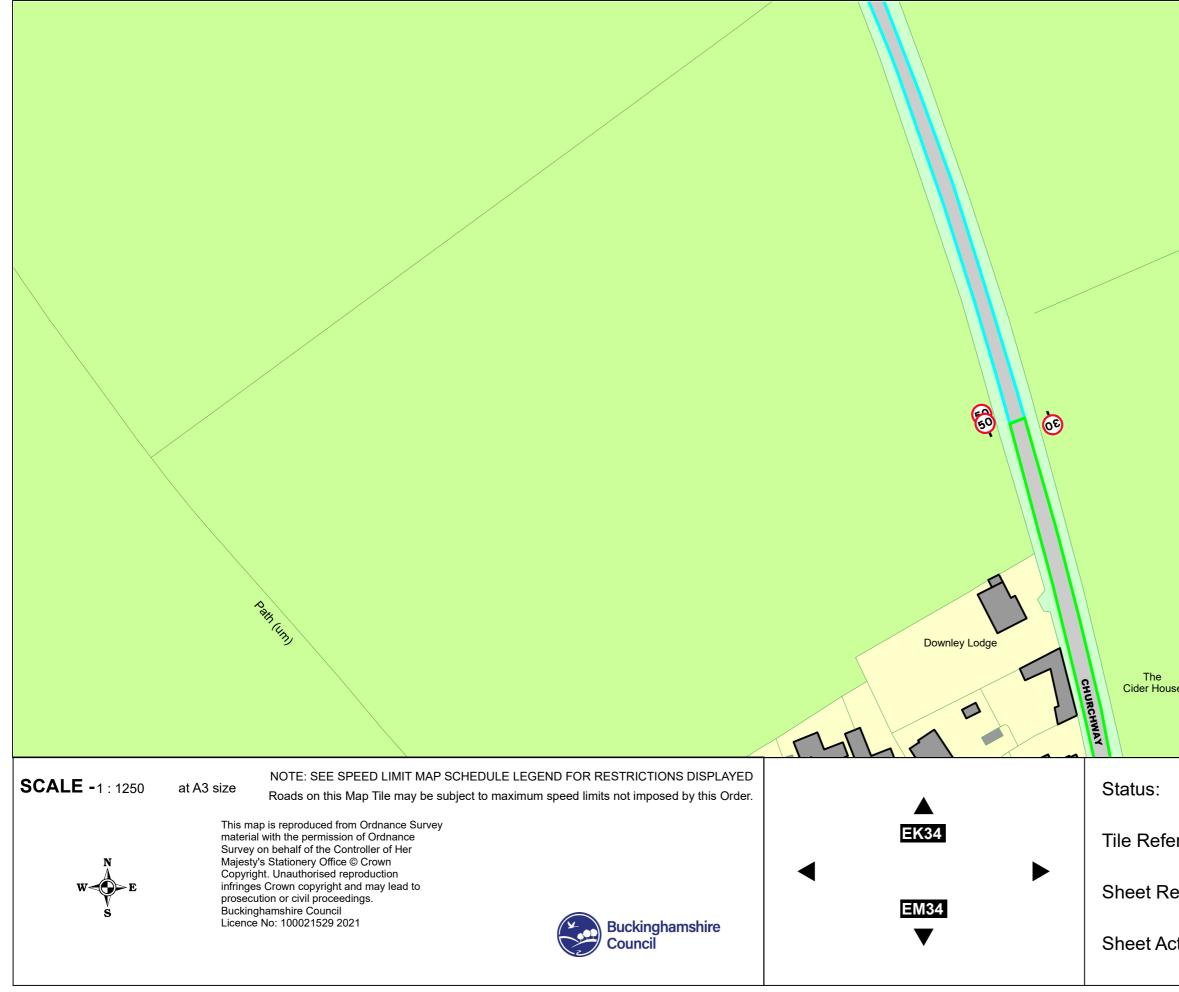
PROPOSED

Tile Ref: EK34

Sheet Revision Number: 0



PROPOSED Tile Ref: EK53 Sheet Revision Number: 0 Sheet Active From: 10/09/2021



se
PROPOSED
rence: Tile Ref: EL34
evision Number: 0
tive From: 10/09/2021

